

# Directional Antenna Assisted Scheme to Reduce Localization Error in Wireless Sensor Networks

# Tarun Dubey, O.P. Sahu

Department of Electronics and Communication Engineering, National Institute of Technology, Kurukshetra- India.

Article Info	ABSTRACT		
<i>Article history:</i> Received Nov 30 <sup>th</sup> , 2012 Accepted Dec 10 <sup>th</sup> , 2012	The existing omni directional antenna assisted schemes for localization of sensors in wireless sensor networks (WSNs) are not very accurate due to various constraints, since issues like sensor distribution, topology control; high cost and localization error obstruct the effectiveness of these algorithms and schemes. This paper presents a modified High Resolution Robust		
<i>Keyword:</i> Average localization error Directional antenna Locator nodes Sensor nodes	Localization (HiRLoc) scheme assisted by a single beam directional antennas for improving the localization in WSNs. Simulation result show that the proposed modified scheme estimates the position of more number of sensor with less average localization error compared to some existing schemes.		
WSNs	Copyright © 2013 Institute of Advanced Engineering and Science. All rights reserved.		
Corresponding Author:			

Tarun Dubey Department of Electronics and Communication Engineering National Institute of Technology, Kurukshetra, India, 136119 Email: tarundubey79@yahoo.co.in

## 1. INTRODUCTION

The rising research interest in the area of WSNs during the past years has enabled many innovative and advanced applications [1]-[4]. These applications require precise location knowledge of sensors sometimes within meters, and at other occasions within a few centimeters [5]-[6]. The algorithms pertaining to localization of sensors are a fundamental focus of researchers and have lead to the development of various positioning schemes in order to support multiple applications on a single wireless sensor network [7]-[13]. These schemes involve some special sensors termed as locators, anchors or beacons, they obtain their locations either manually or through a positioning device and thereafter the locations of other sensors within the network are estimated by interacting with these special sensors and information either related to distance, range or angle is obtained [14]-[15]. The existing schemes provide services, privileges and trust towards the design of WSNs [16-17], but unfortunately fail to broadly highlight issues related to the localization error in WSNs [18]-[20]. This paper presents a modification to the existing HiRLoc scheme [19] assisted by single beam directional antenna for reducing the average localization error. The average localization error for centroid [18] and Secure Range Independent Localization (SeRLoc) [21]-[22] scheme is also evaluated. Simulation results show that the proposed scheme outperforms the above discussed schemes and offers more number of sensors to estimate their positions with less average localization error.

The remainder of the paper is organized as follows. In Section 2, we discuss the assumptions for our network and directional antenna model. Section 3 presents the modified algorithm. Simulation results of the proposed scheme and comparison of its performance with other existing schemes are presented in Section 4. Section 5 concludes the paper.

## 2. ASSUMPTIONS

This section describes the assumptions for the proposed scheme in terms of network model and the directional antenna model.

Journal homepage: http://iaesjournal.com/online/index.php/ IJINS

#### 2.1 The Network Model

We assume that sensor nodes N, with a density  $\rho_s$  are randomly deployed at unknown locations within an area A. We also assume that directional antenna equipped special nodes L, with a density  $\rho_L$ , called as locators are also deployed and  $\rho_S > \rho_L$ . The deployment of the locators is modeled on fixed positions and the deployment of sensors is modeled randomly over an area A. The locators are static with known locations and have single directional communication range and no obstructions are present in the network. The network model is shown in Figure 1.

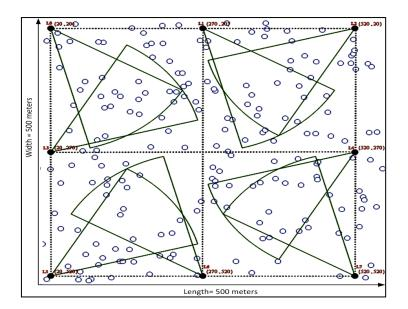


Figure 1.The Grid based network model with eight locator nodes

#### 2.2 The Antenna model

Locators equipped with directional antennas are able to transmit simultaneously and have radiated power  $W_r$  with a directive gain  $G_d > 1$ . They can vary their transmission range from zero to a maximum value  $R_{max}$  further we assume that locators can change their antenna direction, either through changing their orientation or rotating their directional antennas. Sensor nodes inside the boundary of region of intersection (ROI) are only considered for position estimation and calculation of average localization error.

## 3. THE MODIFIED ALGORITHM

We consider a set of sensors N and  $N \subseteq \text{ROI}$ , let *LHs* denote the messages heard by the sensor N; during the transmission. By collecting beacon messages from the set of locators  $L_{0.7}$  the sensors can obtain their location (within an area rather than on a single point) inside the ROI of two locators. In the proposed modification, we assume that a sensor only receives beacon messages from locator and does not receive messages from its neighboring sensors. The sensors that lie in the ROI of two locators can receive beacon message only from their respective locators, where as the sensors that lie outside the ROI are unable to receive the message. The location estimation of sensors is based on beacon information transmitted from a set of locators outfitted with single beam directional antennas. The single beam directional antenna concentrates its energy only in a particular direction and reduces interference of surrounding environment to increase the localization accuracy of sensors that lie within the ROI [23]. The locator transmits in a particular direction with directed gain,  $G_{d}$ :

$$G_d(\theta, \psi) = \frac{4\pi\phi(\theta, \psi)}{\int \phi d\alpha}$$
(1)

 $G_d$  is a function of angles  $\theta$  and  $\psi$ , with  $\phi(\theta, \psi)$  specified as radiation intensity in a particular direction. The orientation of the directional antenna is denoted as  $\alpha$ . If the main lobe of directional antenna is towards a specified direction its radiation pattern can be approximated considering the locator at the center. Hence  $G_d$  also depends on the radiated power  $W_r$ .

$$G_d(\theta, \psi) = \frac{4\pi\phi(\theta, \psi)}{W}$$
(2)

The radiated power is a function of solid angle  $d\Omega$  and can be obtained as,

$$G_d(\theta, \psi) = \frac{4\pi \phi(\theta, \psi)}{\int \psi d\Omega}$$
(3)

According to (3),  $d\Omega$  for a directional antenna is calculated by,

$$d\Omega = \frac{ds}{R^2} \tag{4}$$

The elemental surface area, ds is constant and R is considered as the transmission range of the locator. Since the ROI indicates the confined region where the sensors are tracked, therefore reducing the size of the ROI leads to a decrease in average localization error. We can precisely reduce the size of the ROI by reducing Rof the locators having a fixed position on a grid. Hence the average localization error  $\overline{LE}$ , that depends on the real coordinate X and estimated coordinate  $X_i$  for the sensors that lie inside the boundary of the ROI as

$$\overline{LE} = \frac{1}{|N|} \sum_{i=1}^{N} \frac{\|X - X_i\|}{R}$$
(5)

Algorithm 1 presents the steps of the modified HiRLoc scheme.

#### **Algorithm 1 Modified HiRLoc Scheme**

shown in (5).

The position of locators in our proposed scheme is fixed over a grid, these locators can periodically broadcast beacon message including their current locations. It is obvious that the sensors compute their individual locations by listening to the beacon information sent by each locator. By means of all of the beacons that a sensor detects, the sensor computes an approximate location based on the coordinates of the respective locators that form an overlapping region. The final computed location for the sensors is therefore the ROI where they lie.

### 4. **RESULTS AND DISCUSSION**

In this section, we discuss the simulation results of our proposed scheme and compare the results with centroid, SeRLoc and HiRLoc schemes. The impact of single beam directional antenna on the locators deployed over a grid was evaluated for reducing the average localization error in the modified scheme. Table 1 highlights the simulation parameters. The simulations are performed on Wireless Sensor Network Localization Simulator v1.1 [24].

<sup>1.</sup> Select locators  $L_{0.7}$  with single beam directional antennas

<sup>2.</sup> Deploy locators over grid, such that  $L_{0.7} \in LHs$ 

<sup>4.</sup> Deploy sensor nodes in network area, A

<sup>5.</sup> **define** locator node antenna orientation =  $\alpha$ , locator range = R and directed gain =  $G_d$ 

<sup>6.</sup> Estimate ROI for all locator nodes

<sup>7.</sup> Compute sector intersection for number transmission rounds if any

<sup>8.</sup> if position of nodes  $N \subseteq$  ROI is estimated then calculate average localization error  $\overline{LE}$  with respect to X and  $X_i$ , the coordinates else, go to step 5 end if

<sup>9.</sup> Position of sensor nodes is estimated

Parameter	Value		
Network Area	500m×500m		
Locator radio range	250 m		
Beacon radio range	40 m		
Locator beam width	$45^{\circ}$		
Beacon nodes	50		
Number of locators	8		
Sensor nodes	200		

Table 1.Simulation Parameters

Figure 2 shows the variation in the number of nodes versus the average localization error for the centroid scheme. It was observed that most of the nodes remained unlocalized, and the average localization error was high.

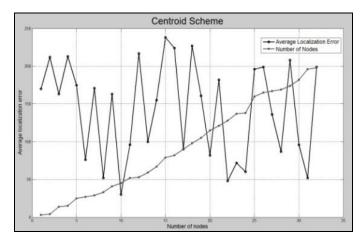


Figure 2.Number of nodes Vs Average localization error for Centroid scheme

The simulation results of the SeRLoc scheme show that the sensor nodes localize with higher accuracy compared to the centroid localization scheme. Figure 3 shows the performance of the SeRLoc scheme which is secure against varying sources of localization error.

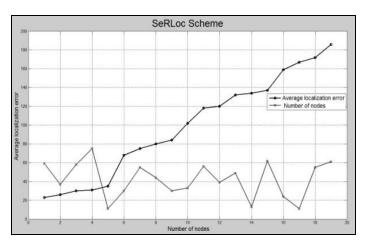


Figure 3.Number of nodes Vs Average localization error for SeRLoc scheme.

Figure 4 refers to the results of a robust and secure scheme, HiRLoc. The performance of this scheme offers more accurate results compared to centroid and SeRLoc schemes in terms of average localization error.

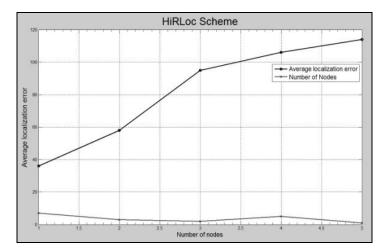


Figure 4.Number of nodes Vs Average localization error for HiRLoc scheme.

The position estimation accuracy for the modified HiRLoc scheme is shown in Figure 5.

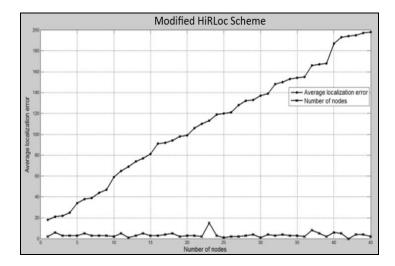


Figure 5.Number of nodes Vs Average localization error for modified HiRLoc scheme.

The increase in accuracy offers reduction in average localization error due to the locators outfitted with single beam directional antennas deployed over the grid experience a decrease in transmission range R, and estimate closer if ROI is reduced. The localization of sensors is more accurate because the distance difference between the estimated position and the real position of a sensor node is less. The proposed scheme has relevance if locators are distributed over a fixed position on a grid, and the ROI for each locator is obtained through the pattern of the single beam directional antenna outfitted on it to arrive at a precise calculation for estimating the position of sensor nodes. The locators are authorized and know their true positions on the grid it is easy for them to estimate the position of other stationary sensor nodes that lie within their ROI. Table 2 provides comparison of the proposed modified scheme with other existing schemes discussed in this paper for the same order of computational complexity. The average localization error calculated for the proposed modified scheme also allows more number of sensor nodes to estimate their positions. The only drawback that is observed in our proposed scheme is with respect to the execution time, which is on the higher side as compared to other schemes.

Observations	Modified HiRLoc scheme	HiRLoc scheme	SeRLoc scheme	Centroid scheme
Execution time(ms)	125	31	93	27
Average localization error(m)	3.51	3.6	42.21	142.18
Number of nodes with estimated positions	45	5	19	32

Table 2. Comparison among discussed localization schemes	Table 2.Com	parison amon	g discussed	localization	schemes
--	-------------	--------------	-------------	--------------	---------

#### 5. CONCLUSIONS

In this paper, we modified the HiRLoc scheme to locate the sensor nodes with consistently less average localization error. The modified scheme utilized the effectiveness of a single beam directional antenna and increased the localization accuracy with less number of locators placed at known locations on a grid. The simulation results show that the modified scheme offers better results for location estimation. The steps of the proposed algorithm are very simple and comparable to other global range free localization schemes. Our simulation studies confirmed that reducing the transmission parameters for the locators placed at a fixed reference points leads to better location estimation of more number of sensors with less average localization error. The suggested scheme can be implemented for information access in multiple applications support [25] for WSNs as a future extension to this work.

#### REFERENCES

- [1] A. Spinosi, M.M.R. Mozumdar, S. Olivien and L. Lavagno, "An Extended Framework for Wireless Sensor Network Applications," *IEEE Consumer Communications and Networking Conference*, pp.965-966, 2011.
- [2] Z. Sun, P. Wang, M.C. Vuran, M.A. Rodhaan, A.M. Dhelaan and I.F. Akyildiz, "Border Sense: Border Patrol though Advanced Wireless Sensor Networks," *Adhoc networks Journal*, vol.9, no.3, pp. 468-477, 2011.
- [3] T. Melodia, D. Pompili and I.F. Akyildiz, "Handling Mobility in Wireless Sensor and Actor Networks," *IEEE Transactions on Mobile Computing*, vol. 9, no. 2, pp. 160-173, Feb. 2010.
- [4] Ramjee Prasad. Third Generation Mobile Communication Systems, Artech House Universal Personal Communications Library.ISBN-10: 1580530826, 2000.
- [5] J. Jeong, S. Guo, T. He and D.H.C. Du, "Autonomous Passive Localization Algorithm for Road Sensor Networks," *IEEE Transactions on Computers*, vol.60, pp.1622-1637, 2011.
- [6] L. Cheng, C. D. Wu and Y. Zhou Zhang, "Indoor Robot Localization based on Wireless Sensor Networks," *IEEE Transactions on Consumer Electronics*, vol.57, pp.1099-1104, 2011.
- [7] S. Tobgay, R. Olsen, L. Rasmus and R. Prasad, "Architecture for running multiple application on a single wireless sensor network: a proposal," *1 st International Conference on Advances in Computing and Communication*. Springer, pp. 37-45, 2011.
- [8] L. Zhiwei and W. Wang, "Node Localization through Physical Layer Network Coding: Bootstrap, Security and Accuracy," *Ad-Hoc Networks*, pp.1267-1277, 2012.
- [9] W. Yong, "Localization in Wireless Sensor Networks via Support Vector Regression," *Genetic and Evolutionary Computing*, pp. 549-552, 2009.
- [10] A. Pal, "Localization Algorithms in Wireless Sensor Networks: Current Approaches and Future Challenges," *The Journal of Macrothink Institute Network Protocols and Algorithms*, vol.2, no.1, pp. 45-74, 2010.
- [11] T. He, C. Huang, B. Blum, J. Stankovic and T. Abdelzaher, "Range Free Localization Schemes in Large Scale Sensor Network," *Proceedings of MOBICOM*, pp. 81-95, 2003.
- [12] Boukerche, A. Oliveira, E.F. Nakamura and A.A.F. Loureiro, "Localization Systems for WSN," *IEEE Wireless Communication*, vol.14, pp. 6-12, 2007.
- [13] D. Nicolescu and B. Nath, "Ad-Hoc Positioning Systems (APS)," *Proceedings of IEEE GLOBECOM*, vol. 5, pp. 2926-2931,2011.
- [14] S. Guolin, C. Jie, G. Wei and K.J.R. Liu, "Signal processing techniques in network-aided positioning: a survey of state of the art positioning designs," *IEEE Signal Processing Magazine*, vol.22, no. 4, pp. 12-23.2005.
- [15] P. Deng and P.Z. Fan, "An AoA assisted ToA positioning system," In Proceedings of International Conference on Communication Technology, pp. 1501-1504,2000.

- [16] B. Bhuyan, H. Kumar, N. Sarma, A. Kar and R. Mall, "Quality of Service Provisions in Wireless Sensor Networks and Related Challenges," pp.861-868, 2010.
- [17] M. Alameen and K. Supkwak, "Social Issues in Wireless Sensor Networks with Healthcare Perspective," *The International Arab Journal of Information Technology*, vol. 8, no.1, pp.52-58, 2011.
- [18] M.C. Vuran, and I.F. Akyildiz, "Error Control in Wireless Sensor Networks: A Cross Layer Analysis," *IEEE/ACM Transactions on Networking*, vol. 17, no. 4, pp. 1186-1199, 2009.
- [19] L. Lazos and R. Poovendran, "HiRLoc: High Resolution Robust Localization for Wireless Sensor Networks," *IEEE Journal on Selected Areas in Communications*, vol.7, no.5, pp. 28-34, 2000.
- [20] N. Bulusu, J. Heidemann and D. Estrin. "GPS less low cost Outdoor Localization for very Small Devices," IEEE Personal Communication Magazine, vol.7, no.5, pp.28-34.2000.
- [21] L. Lazos and R. Poovendran, "SerLoc: Robust Localization for Wireless Sensor Networks," ACM Trans. Sensor Network, vol.1, no.1, pp.73-100, 2005.
- [22] J. Jiang, G. Han, C. Zhu, Y. Dang and N. Zhang, "Secure Localization in Wireless Sensor Networks: A Survey," *Journal of Communication*, vol.6, no.6, pp. 460-470, 2011.
- [23] C.H. Ou, "A Localization Scheme for Wireless Sensor Network with Directional Antennas," *IEEE Sensors Journal*, vol.11, pp. 1607-1616, 2011.
- [24] http://www.codeproject.com/Articles/225536/Wireless Sensor Network Localization Simulator-v1.
- [25] S. Tobgay, R. Olsen, L. Rasmus, R. Prasad, "Adaptive Information Access in Multiple Applications Support Wireless Sensor Network." In 8th International Symposium on Communication Systems, Networks & Digital Signal Processing (CSNDSP), pp. 1-4, 2012.

# **BIOGRAPHY OF AUTHORS**



Tarun Dubey is currently pursuing his Ph.D. from Department of Electronics and Communication Engineering, National Institute of Technology, Kurukshetra, India. His research interests include wireless sensor networks, digital communication and electronic war fare systems.



O.P. Sahu is presently working as Professor and Head in Department of Electronics and Communication Engineering, National Institute of Technology, Kurukshetra, India. He has more than 65 papers in his credit in various national and international conferences and journals. His research interests and specialization areas include signal and systems, digital signal processing, communication engineering and fuzzy systems.